IT34



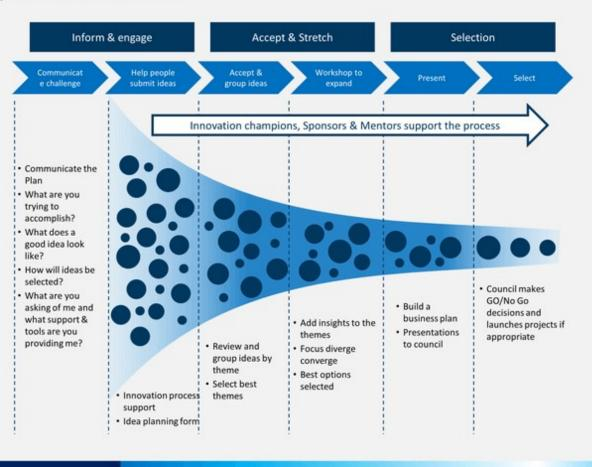
Rasmus Lindeneg Johansen

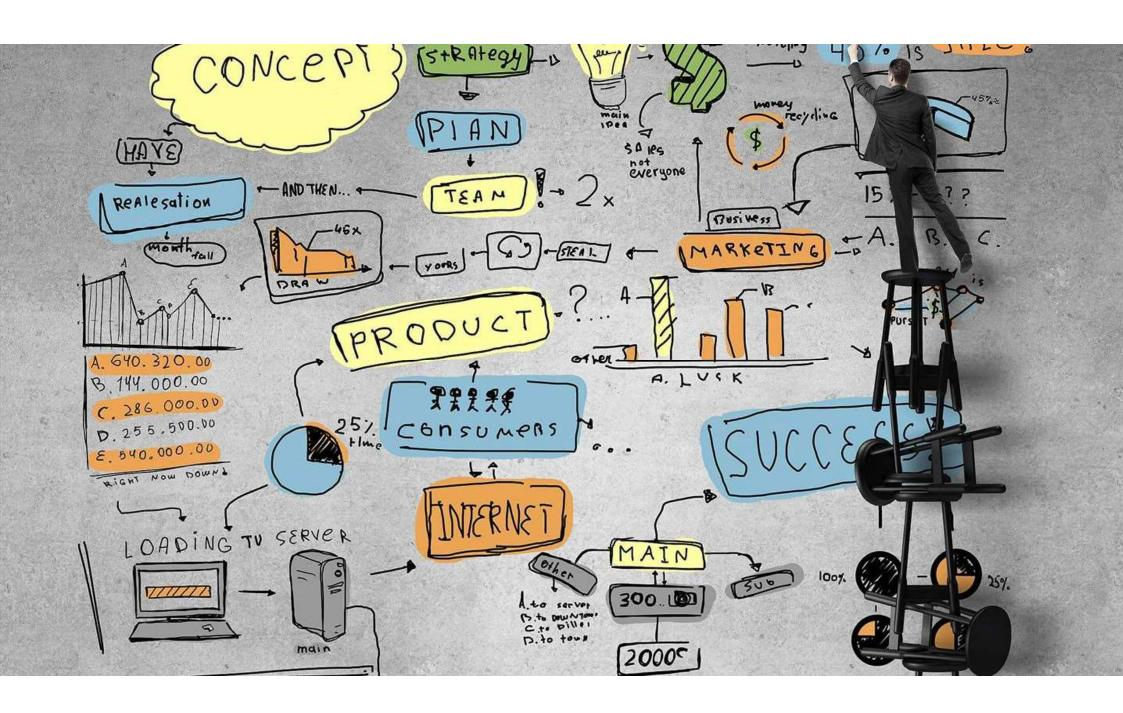
- 2003, Charted Surveyor, Aalborg University
- 15 years in COWI Mapping and about 2 years in IT34
 - Ended up as Senior Project Manager
 - Presently product owner of PointView and SmartSurvey
- Geodata production
 - 3D City modeling, Orthophoto, Oblique imagery, Aerial LiDAR, Terrain models, Vector mapping, Panorama images for Denmark, UAV acquisition for inspection, 3D content for simulations, etc

Innovation is Easy!

INNOVATION FUNNEL

Enter your sub headline here





DEN RØDE TRÅD

Fra udfordring til løsning



December 2018: Milepæl

Erkendelse af at løsningen ikke skulle kræve andet udstyr end en mobiltelefon, som alle har i lommen.



April 2019: Milepæl

Version 1.0 klar i AppStore og GooglePlay. Testes af Novafos og Aarhus Vand.



September 2018:

Workshop, mock-up af første idé Dataindsamlig hos graveentreprenør

Dataindsamlig hos graveentrepr uden behov for landmåler




Januar-marts 2019: Sprint

App-udvikling Software-udvikling

Repeat






Version 2 in 2020 Version 3 in 2021

Version 4 in 2022





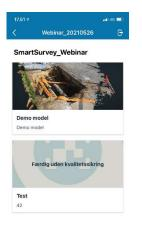
PointView & SmartSurvey



SmartSurvey, PointView og Dashboard

SmartSurvey

Mobil app til indsamling af videodata



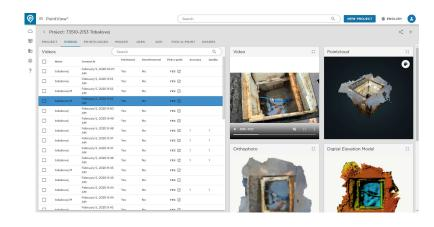
PointView


Online platform forankret i browser til visualisering af massive datamængder



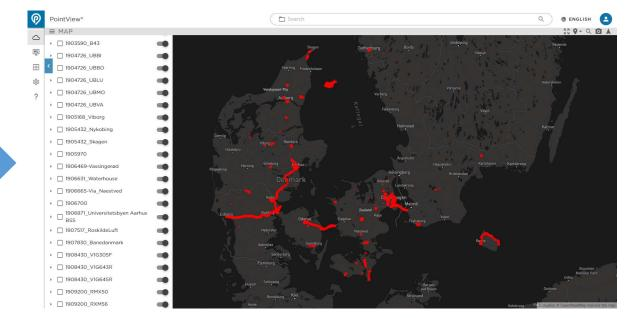
Dashboard

Administration af data samt visualisering af dokumentation



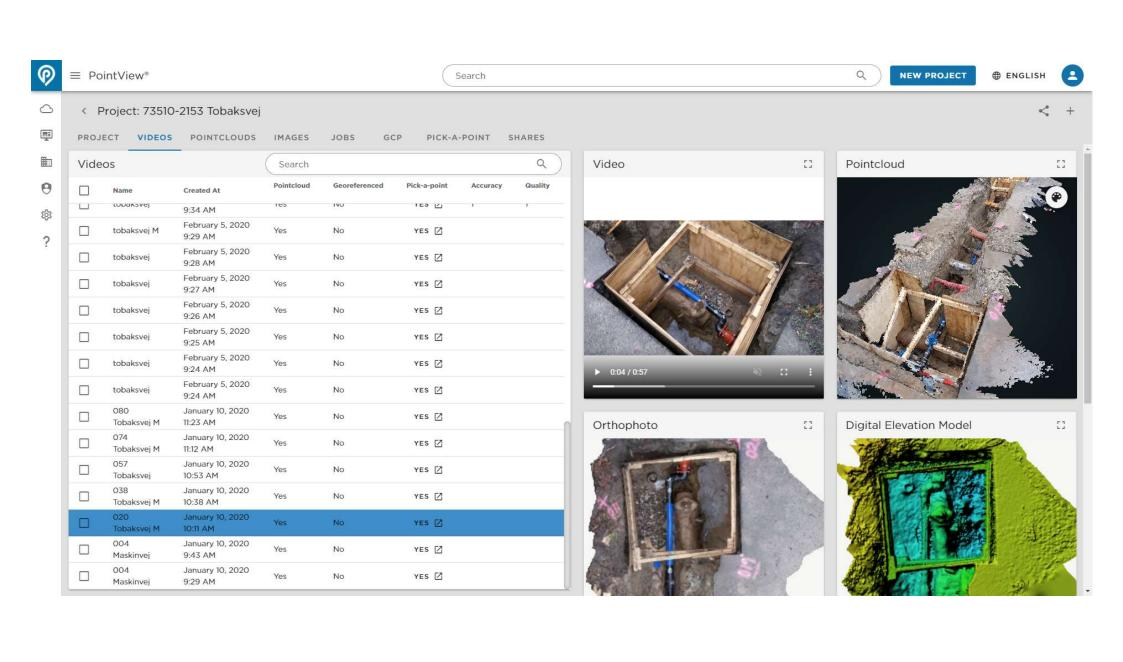


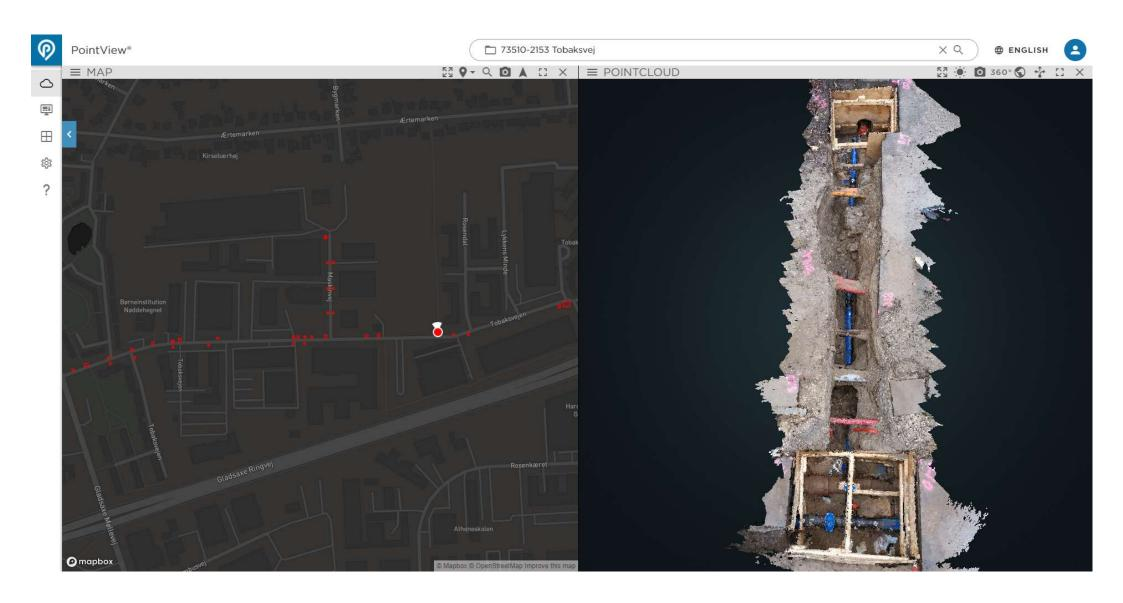
SmartSurvey

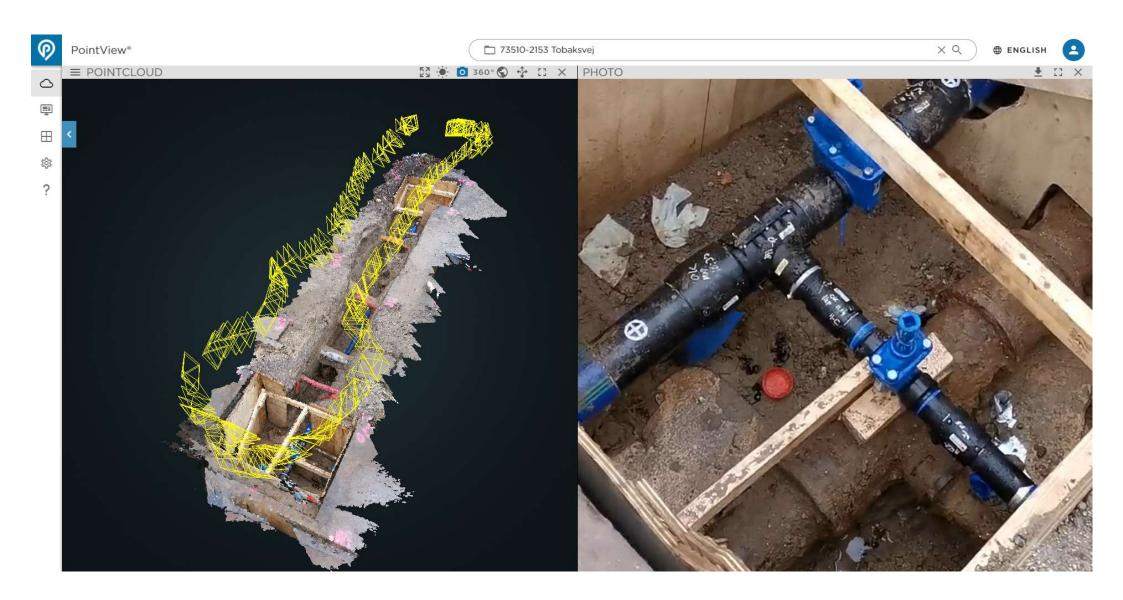


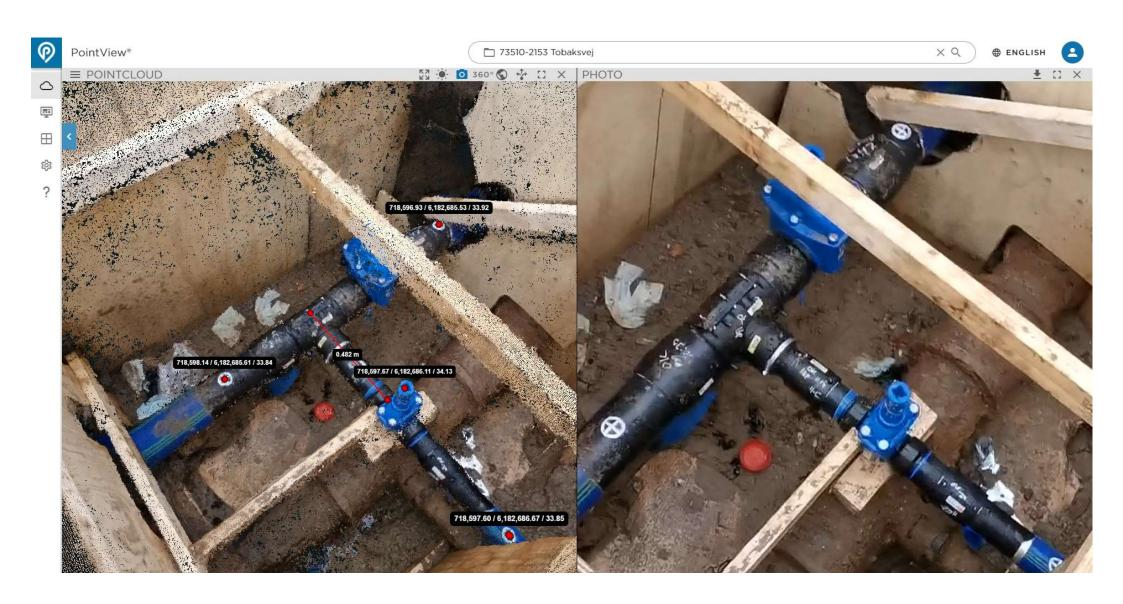


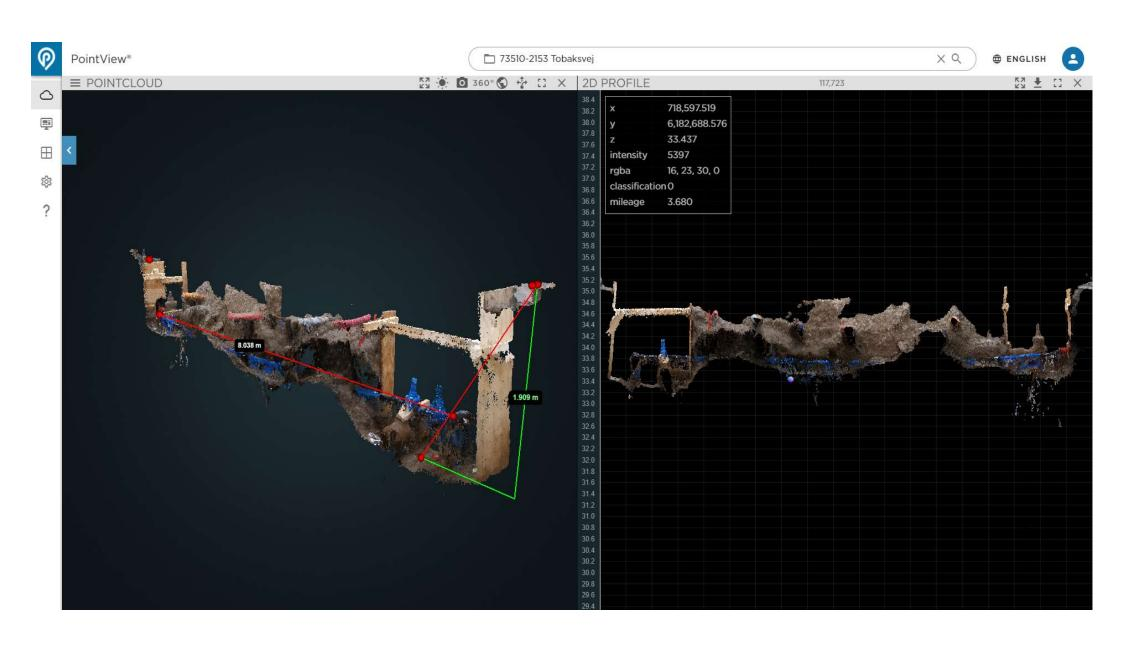


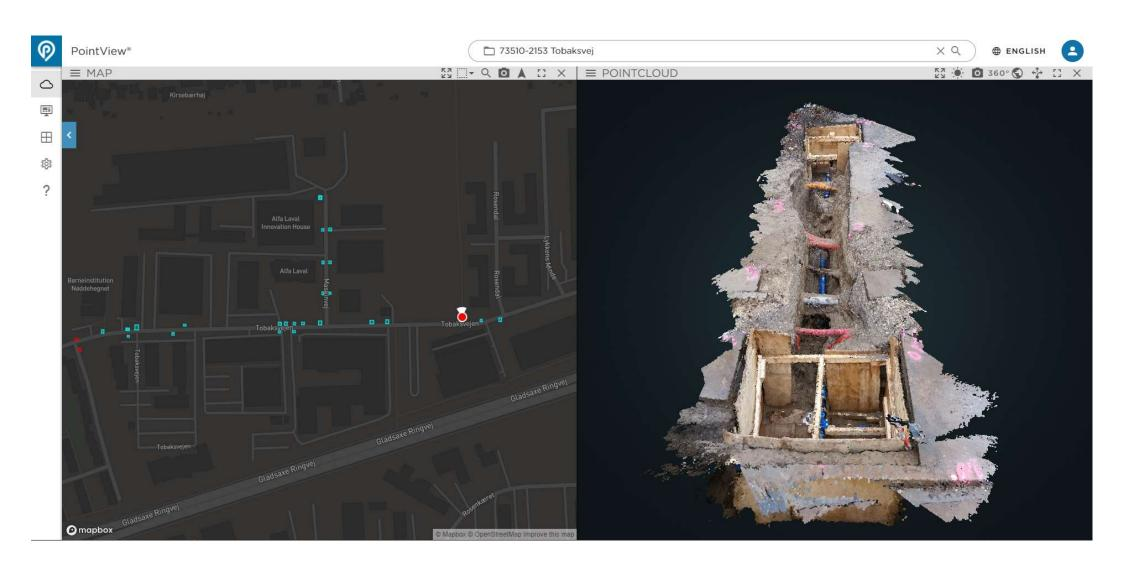










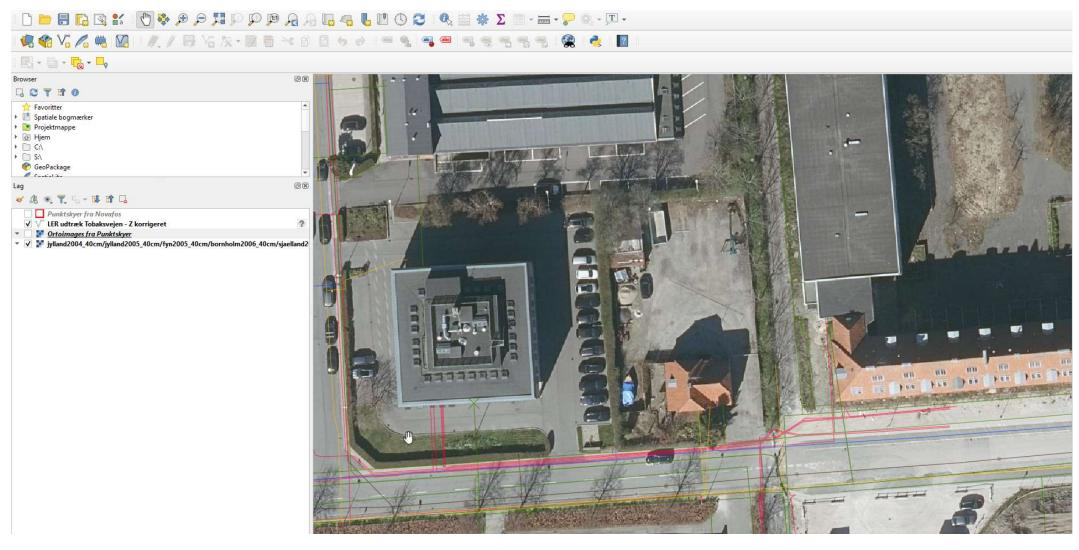




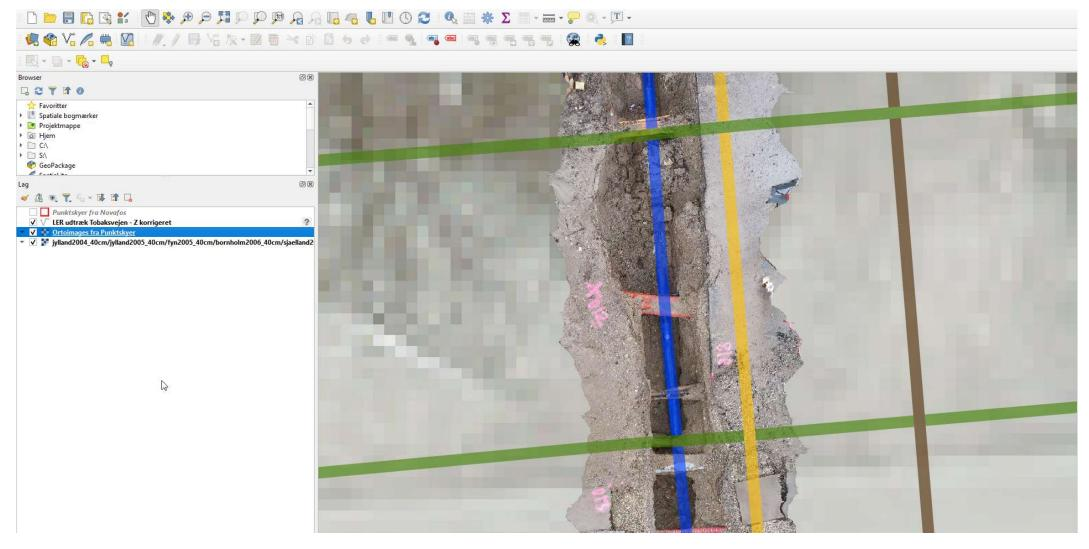


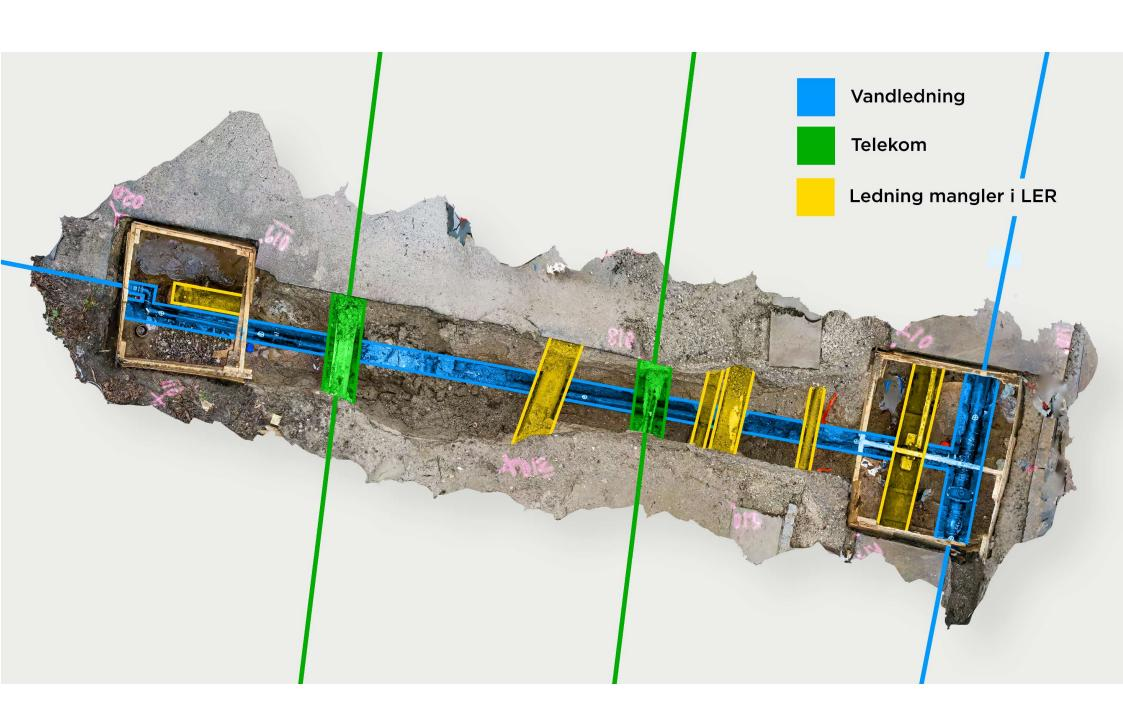


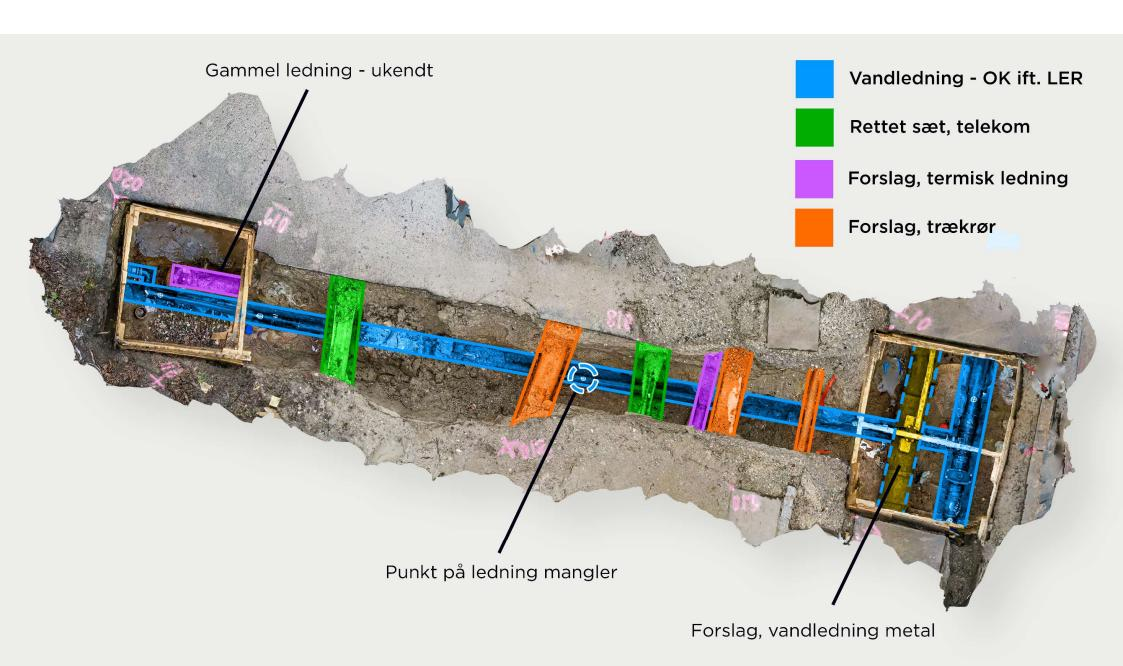
Q-GIS example

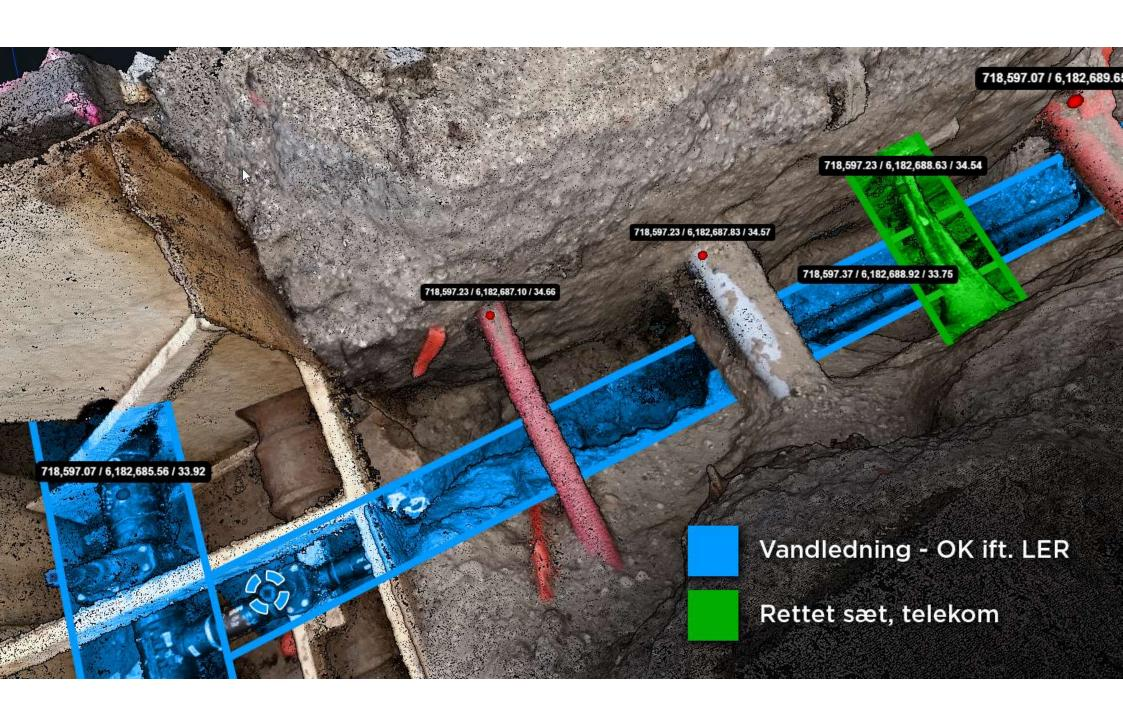


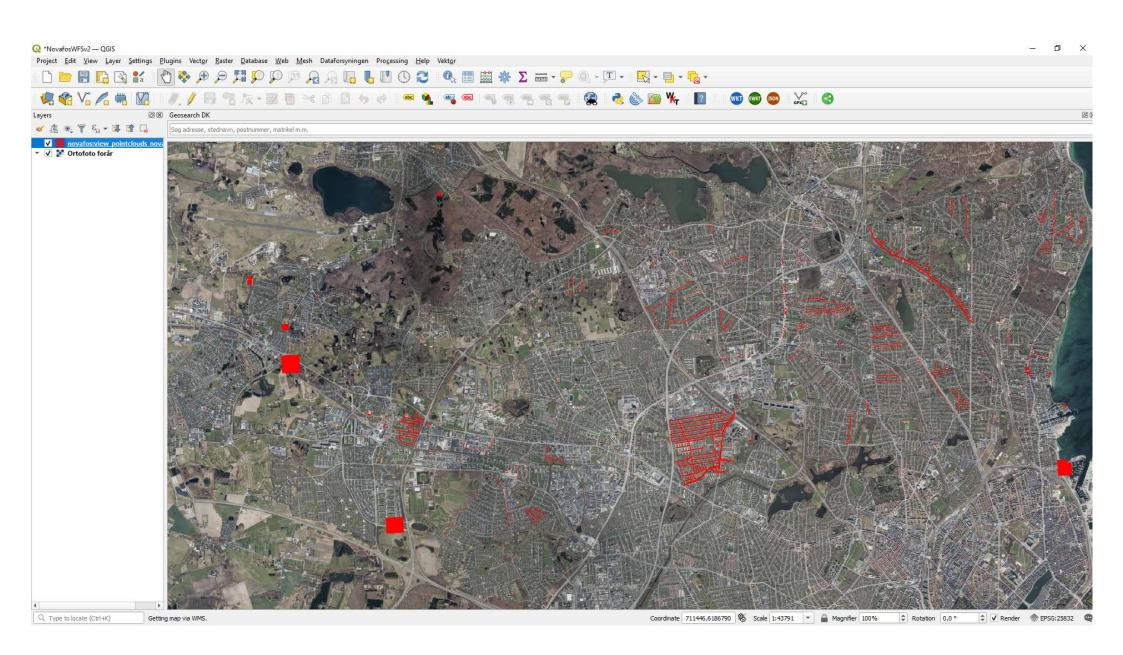
Q-GIS example

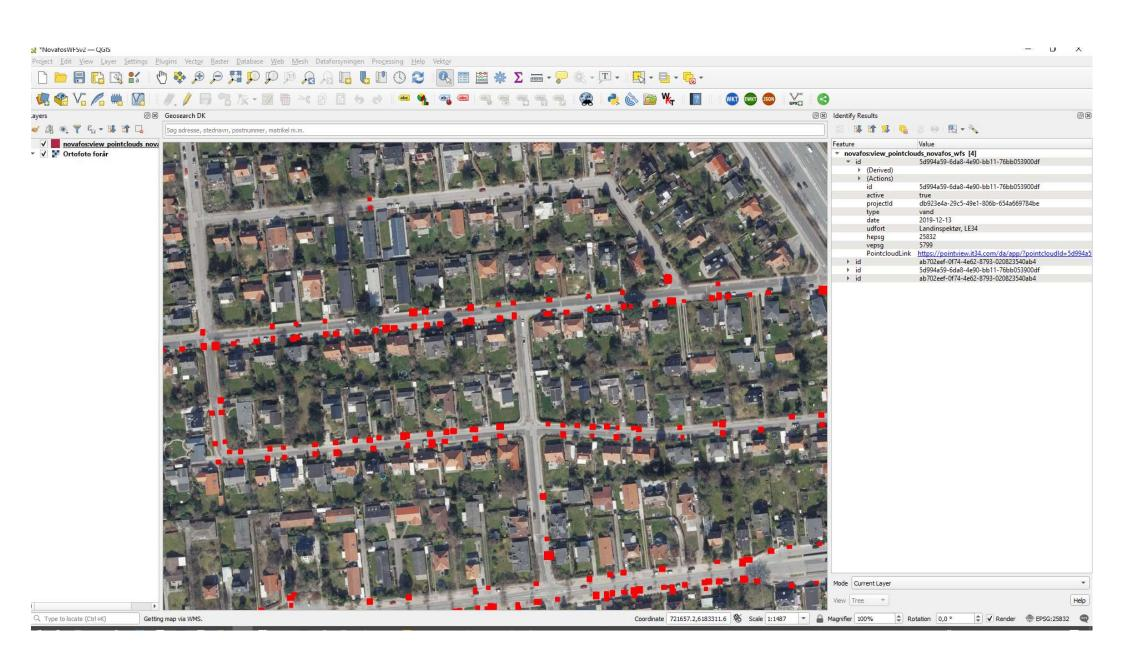

















Questions and Comments

Rasmus Lindeneg Johansen RLJ@it34.com